





AN EMPLOYEE-OWNED COMPANY

CERTIFIED MAIL RETURN RECEIPT REQUESTED

September 26, 2018

Pennsylvania Game Commission Bureau of Wildlife Habitat Management Division of Environmental Planning and Habitat Protection 2001 Elmerton Avenue Harrisburg, Pennsylvania 17110-9797

Re:

PNDI Project Environmental Review Halifax Township Act 537 Plan Halifax Township, Dauphin County, Pennsylvania

Dear Sir or Madam:

I am contacting you to request comment on possible impact upon natural resources within your jurisdiction. Please find enclosed one (1) copy each of the following:

- Project narrative
- USGS map
- National Wetland Inventory maps
- PNDI Project Environmental Review Receipt for Halifax Township Act 537 Plan (PNDI-667792)
- Proposed sewer extension exhibit

Please contact me if you have any questions or need further information. I look forward to hearing from you.

Very Truly Yours,

Herbert, Rowland & Grubic, Inc.

Cory J. Salmon, E.I.T., PMP

Project Manager

CJS/JH 002838.0426

P:\0028\002838_0426\Admin\ACT 537 Plan\Draft Report\Appendices\Appendix J - Correspondence\PNDI\01 PAGC Letter.doc

Enclosures

c: File

Halifax Township Act 537 Plan PNDI Project Environmental Review

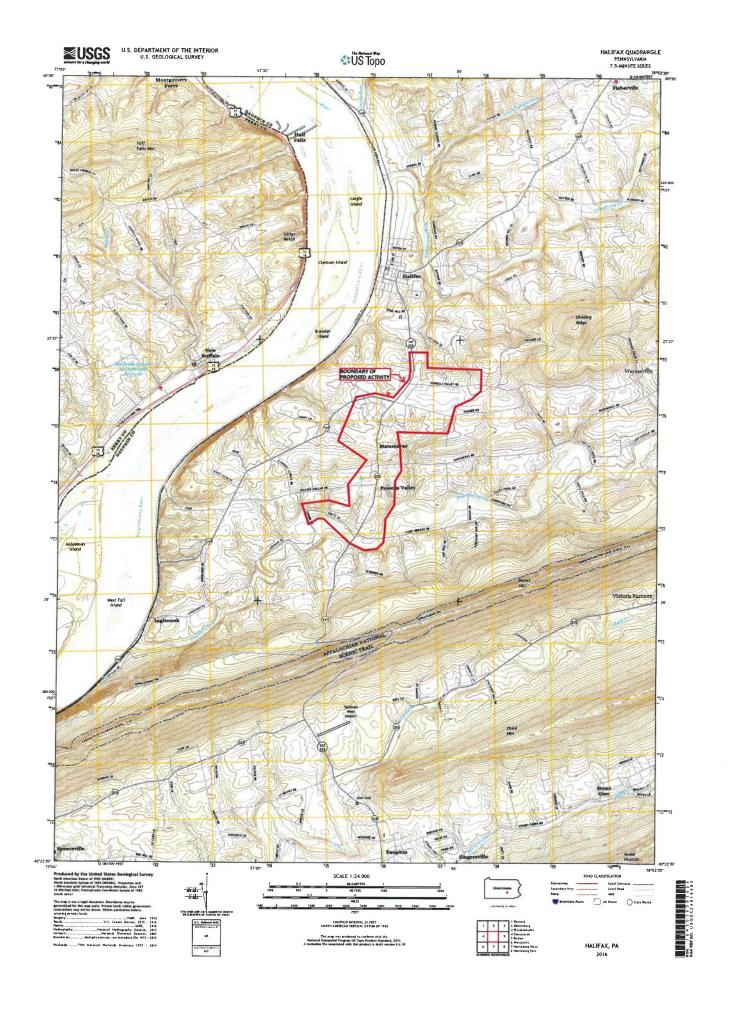
Project Narrative

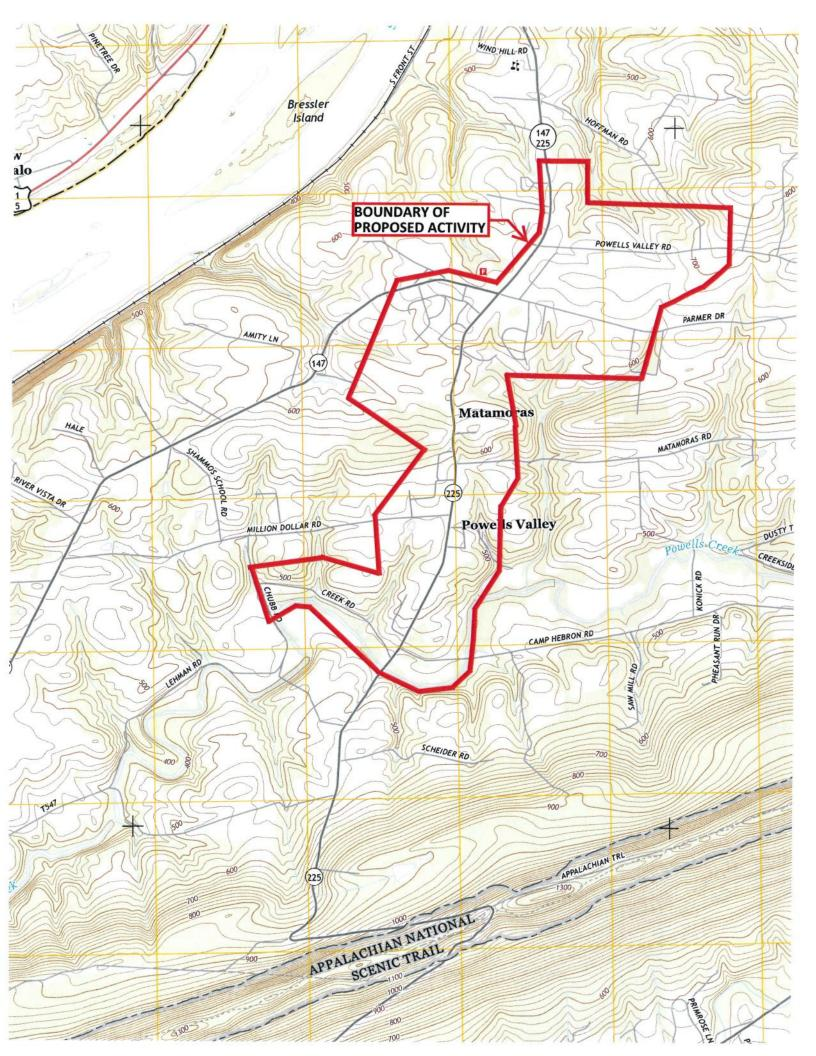
Halifax Township is currently preparing an Act 537 Plan for the entire Township. There are three focus areas in the Township. The first focus area generally consists of the Matamoras, Route 147 & 225, and Triangle & Lenker Estates areas located within the Township. The second and third focus areas are the areas surrounding the community of Tourist Park and surrounding the Fetterhoff Church, both located within the Township.

At this time, the only sewer extension proposed to be included in the 0-5 year planning period for the Township will serve the Matamoras, Route 147 & 225, and Triangle & Lenker Estates areas. The proposed sewer extension is indicated on the attached map. Sewer like construction work in this area will likely involve the installation of a combination of gravity sewer main, low-pressure sewer main, pumping station and individual grinder pump units at select residences. The sewer installation will connect to the existing Halifax Area Water and Sewer Authority's collection system near the intersection of Routes 147 and 225 in Halifax Township.

The PNDI search indicated the project may have a potential impact upon natural resources within your jurisdiction. Attached are the USGS and National Wetland Inventory maps with the approximate boundary of proposed activity identified. In addition, an exhibit with the proposed sewer extension has been included. With the exception of proposed pump stations, all new facilities will be constructed below grade, mostly within Township and PennDOT rights-of-way.

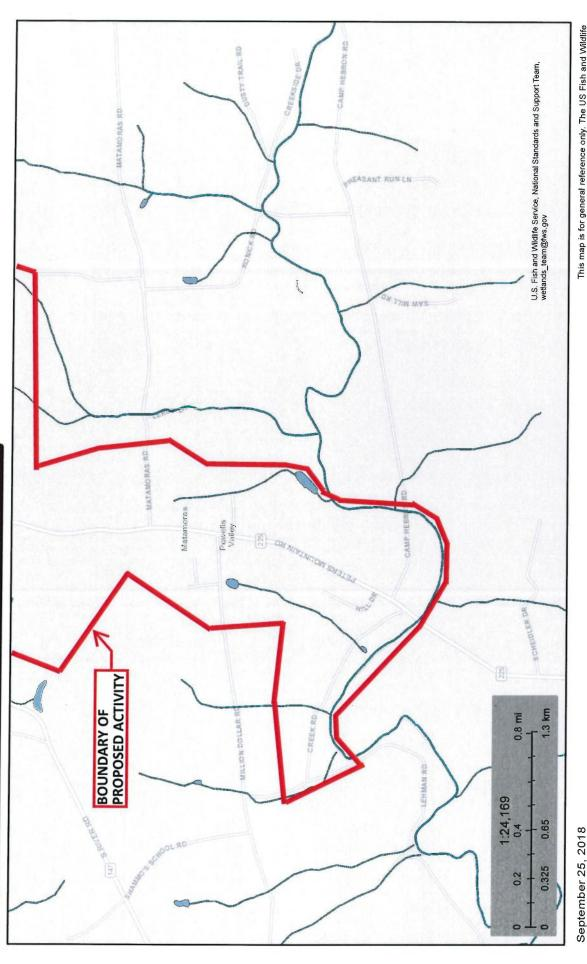
The total area studied is the entire Halifax Township which comprises approximately 20,339 acres. The disturbance from the potential Matamoras sewer extension would be approximately five (5) acres.





National Wetlands Inventory U.S. Fish and Wildlife Service

Wetlands - Lower Matamoras Extension



Wetlands

Estuarine and Marine Deepwater

Estuarine and Marine Wetland

Freshwater Pond

Freshwater Forested/Shrub Wetland Freshwater Emergent Wetland

Lake

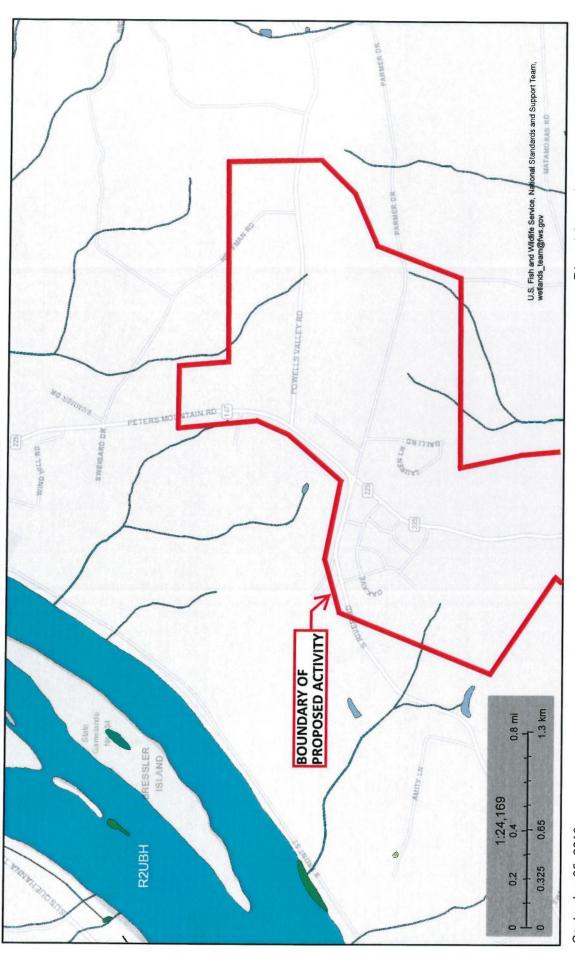
Other

Riverine

This map is for general reference only. The US Fish and Wildlife Service is not responsible for the accuracy or currentness of the base data shown on this map. All wetlands related data should be used in accordance with the layer metadata found on the Wetlands Mapper web site.

U.S. Fish and Wildlife Service National Wetlands Inventory

Wetlands - Upper Matamoras Extension



September 25, 2018

Wetlands

Estuarine and Marine Deepwater

Estuarine and Marine Wetland

Freshwater Pond

Freshwater Emergent Wetland

Freshwater Forested/Shrub Wetland

Other

Lake

Riverine

This map is for general reference only. The US Fish and Wildlife Service is not responsible for the accuracy or currentness of the base data shown on this map. All wetlands related data should be used in accordance with the layer metadata found on the Wetlands Mapper web site.

National Wetlands Inventory (NW) This page was produced by the NW mapper

1. PROJECT INFORMATION

Project Name: Halifax Township Act 537 Plan

Date of Review: 9/25/2018 07:16:29 PM

Project Category: Waste Transfer, Treatment, and Disposal, Liquid waste/Effluent, Sewage module/Act 537 plan

Project Area: 1,013.72 acres

County(s): Dauphin

Township/Municipality(s): HALIFAX

ZIP Code: 17032

Quadrangle Name(s): HALIFAX

Watersheds HUC 8: Lower Susquehanna-Penns

Watersheds HUC 12: Armstrong Creek; Haldeman Island-Susquehanna River; Powell Creek

Decimal Degrees: 40.442166, -76.930622

Degrees Minutes Seconds: 40° 26' 31.7962" N, 76° 55' 50.2403" W

2. SEARCH RESULTS

Agency	Results	Response FURTHER REVIEW IS REQUIRED, See Agency Response	
PA Game Commission	Potential Impact		
PA Department of Conservation and Natural Resources	No Known Impact	No Further Review Required	
PA Fish and Boat Commission	No Known Impact	No Further Review Required	
U.S. Fish and Wildlife Service	No Known Impact	No Further Review Required	

As summarized above, Pennsylvania Natural Diversity Inventory (PNDI) records indicate there may be potential impacts to threatened and endangered and/or special concern species and resources within the project area. If the response above indicates "No Further Review Required" no additional communication with the respective agency is required. If the response is "Further Review Required" or "See Agency Response," refer to the appropriate agency comments below. Please see the DEP Information Section of this receipt if a PA Department of Environmental Protection Permit is required.

Project Search ID: PNDI-667792

Halifax Township Act 537 Plan



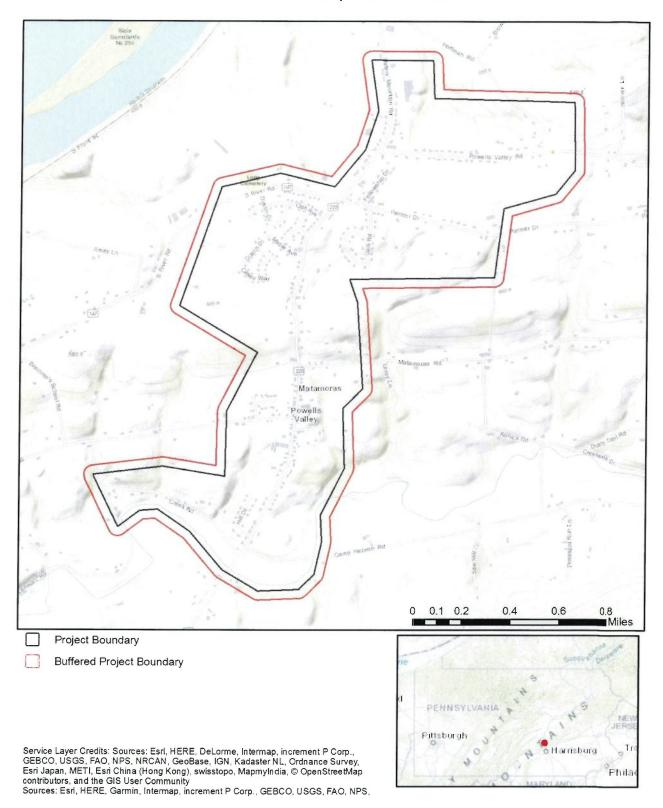
Project Boundary

Buffered Project Boundary

Service Layer Credits: Sources: Esri, HERE, DeLorme, Intermap, increment P Corp., GEBCO, USGS, FAO, NPS, NRCAN, GeoBase, IGN, Kadaster NL, Ordnance Survey, Esri Japan, METI, Esri China (Hong Kong), swisstopo, Mapmylndia, © OpenStreetMap contributors, and the GIS User Community Esri, HERE, Garmin, © OpenStreetMap contributors, and the GIS user community



Halifax Township Act 537 Plan



3. AGENCY COMMENTS

Regardless of whether a DEP permit is necessary for this proposed project, any potential impacts to threatened and endangered species and/or special concern species and resources must be resolved with the appropriate jurisdictional agency. In some cases, a permit or authorization from the jurisdictional agency may be needed if adverse impacts to these species and habitats cannot be avoided.

These agency determinations and responses are **valid for two years** (from the date of the review), and are based on the project information that was provided, including the exact project location; the project type, description, and features; and any responses to questions that were generated during this search. If any of the following change: 1) project location, 2) project size or configuration, 3) project type, or 4) responses to the questions that were asked during the online review, the results of this review are not valid, and the review must be searched again via the PNDI Environmental Review Tool and resubmitted to the jurisdictional agencies. The PNDI tool is a primary screening tool, and a desktop review may reveal more or fewer impacts than what is listed on this PNDI receipt. The jursidictional agencies **strongly advise against** conducting surveys for the species listed on the receipt prior to consultation with the agencies.

PA Game Commission

RESPONSE:

Further review of this project is necessary to resolve the potential impact(s). Please send project information to this agency for review (see WHAT TO SEND).

PGC Species: (Note: The Pennsylvania Conservation Explorer tool is a primary screening tool, and a desktop review may reveal more or fewer species than what is listed below.)

Scientific Name	Common Name	Current Status
Sensitive Species**		Special Concern Species*

PA Department of Conservation and Natural Resources RESPONSE:

No Impact is anticipated to threatened and endangered species and/or special concern species and resources.

PA Fish and Boat Commission

RESPONSE:

No Impact is anticipated to threatened and endangered species and/or special concern species and resources.

U.S. Fish and Wildlife Service

RESPONSE:

No impacts to **federally** listed or proposed species are anticipated. Therefore, no further **consultation/coordination** under the Endangered Species Act (87 Stat. 884, as amended; 16 U.S.C. 1531 et seq. is required. Because no take of federally listed species is anticipated, none is authorized. This response does not reflect potential Fish and Wildlife Service concerns under the Fish and Wildlife Coordination Act or other authorities.

- * Special Concern Species or Resource Plant or animal species classified as rare, tentatively undetermined or candidate as well as other taxa of conservation concern, significant natural communities, special concern populations (plants or animals) and unique geologic features.
- ** Sensitive Species Species identified by the jurisdictional agency as collectible, having economic value, or being susceptible to decline as a result of visitation.

Project Search ID: PNDI-667792

Project Search ID: PNDI-667792

WHAT TO SEND TO JURISDICTIONAL AGENCIES

If project information was requested by one or more of the agencies above, upload* or email* the following information to the agency(s). Instructions for uploading project materials can be found here. This option provides the applicant with the convenience of sending project materials to a single location accessible to all three state agencies. Alternatively, applicants may email or mail their project materials (see AGENCY CONTACT INFORMATION).

*Note: U.S.Fish and Wildlife Service requires applicants to mail project materials to the USFWS PA field office (see AGENCY CONTACT INFORMATION). USFWS will not accept project materials submitted electronically (by upload or email).

Check-list of Minimum Materials to be submitted:

- Project narrative with a description of the overall project, the work to be performed, current physical characteristics of the site and acreage to be impacted.
- A map with the project boundary and/or a basic site plan(particularly showing the relationship of the project to the physical features such as wetlands, streams, ponds, rock outcrops, etc.)

In addition to the materials listed above, USFWS REQUIRES the following

SIGNED copy of a Final Project Environmental Review Receipt

The inclusion of the following information may expedite the review process.

- Color photos keyed to the basic site plan (i.e. showing on the site plan where and in what direction each photo was taken and the date of the photos)
- ___Information about the presence and location of wetlands in the project area, and how this was determined (e.g., by a qualified wetlands biologist), if wetlands are present in the project area, provide project plans showing the location of all project features, as well as wetlands and streams.

4. DEP INFORMATION

The Pa Department of Environmental Protection (DEP) requires that a signed copy of this receipt, along with any required documentation from jurisdictional agencies concerning resolution of potential impacts, be submitted with applications for permits requiring PNDI review. Two review options are available to permit applicants for handling PNDI coordination in conjunction with DEP's permit review process involving either T&E Species or species of special concern. Under sequential review, the permit applicant performs a PNDI screening and completes all coordination with the appropriate jurisdictional agencies prior to submitting the permit application. The applicant will include with its application, both a PNDI receipt and/or a clearance letter from the jurisdictional agency if the PNDI Receipt shows a Potential Impact to a species or the applicant chooses to obtain letters directly from the jurisdictional agencies. Under concurrent review, DEP, where feasible, will allow technical review of the permit to occur concurrently with the T&E species consultation with the jurisdictional agency. The applicant must still supply a copy of the PNDI Receipt with its permit application. The PNDI Receipt should also be submitted to the appropriate agency according to directions on the PNDI Receipt. The applicant and the jurisdictional agency will work together to resolve the potential impact(s). See the DEP PNDI policy at https://conservationexplorer.dcnr.pa.gov/content/resources.

Project Search ID: PNDI-667792

5. ADDITIONAL INFORMATION

The PNDI environmental review website is a preliminary screening tool. There are often delays in updating species status classifications. Because the proposed status represents the best available information regarding the conservation status of the species, state jurisdictional agency staff give the proposed statuses at least the same consideration as the current legal status. If surveys or further information reveal that a threatened and endangered and/or special concern species and resources exist in your project area, contact the appropriate jurisdictional agency/agencies immediately to identify and resolve any impacts.

For a list of species known to occur in the county where your project is located, please see the species lists by county found on the PA Natural Heritage Program (PNHP) home page (www.naturalheritage.state.pa.us). Also note that the PNDI Environmental Review Tool only contains information about species occurrences that have actually been reported to the PNHP.

6. AGENCY CONTACT INFORMATION

PA Department of Conservation and Natural Resources

Bureau of Forestry, Ecological Services Section 400 Market Street, PO Box 8552 Harrisburg, PA 17105-8552 Email: RA-HeritageReview@pa.gov

PA Fish and Boat Commission

Name:

Division of Environmental Services 595 E. Rolling Ridge Dr., Bellefonte, PA 16823 Email: RA-FBPACENOTIFY@pa.gov

U.S. Fish and Wildlife Service

Pennsylvania Field Office Endangered Species Section 110 Radnor Rd; Suite 101 State College, PA 16801 NO Faxes Please

PA Game Commission

Bureau of Wildlife Habitat Management Division of Environmental Planning and Habitat Protection 2001 Elmerton Avenue, Harrisburg, PA 17110-9797

Email: RA-PGC_PNDI@pa.gov

NO Faxes Please

7. PROJECT CONTACT INFORMATION

Taille.		
Company/Business Name: Address:		
City, State, Zip:		
Phone:() Email:	Fax:()	
size/configuration, project typ	changes, or if the answers to any question	uding project location, project and complete. In addition, if the project type, as that were asked during this online review
applicant/project proponent s	ignature	date

Project Search ID: PNDI-667792

5. ADDITIONAL INFORMATION

The PNDI environmental review website is a preliminary screening tool. There are often delays in updating species status classifications. Because the proposed status represents the best available information regarding the conservation status of the species, state jurisdictional agency staff give the proposed statuses at least the same consideration as the current legal status. If surveys or further information reveal that a threatened and endangered and/or special concern species and resources exist in your project area, contact the appropriate jurisdictional agency/agencies immediately to identify and resolve any impacts.

For a list of species known to occur in the county where your project is located, please see the species lists by county found on the PA Natural Heritage Program (PNHP) home page (www.naturalheritage.state.pa.us). Also note that the PNDI Environmental Review Tool only contains information about species occurrences that have actually been reported to the PNHP.

6. AGENCY CONTACT INFORMATION

PA Department of Conservation and Natural Resources

Bureau of Forestry, Ecological Services Section 400 Market Street, PO Box 8552 Harrisburg, PA 17105-8552 Email: RA-HeritageReview@pa.gov

PA Fish and Boat Commission

Name: JEFF HARMAN

Division of Environmental Services 595 E. Rolling Ridge Dr., Bellefonte, PA 16823 Email: RA-FBPACENOTIFY@pa.gov

U.S. Fish and Wildlife Service

Pennsylvania Field Office Endangered Species Section 110 Radnor Rd; Suite 101 State College, PA 16801 NO Faxes Please

PA Game Commission

Bureau of Wildlife Habitat Management Division of Environmental Planning and Habitat Protection 2001 Elmerton Avenue, Harrisburg, PA 17110-9797

Email: RA-PGC_PNDI@pa.gov

NO Faxes Please

7. PROJECT CONTACT INFORMATION

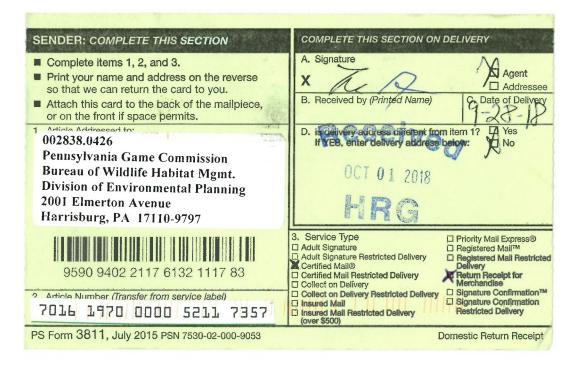
Company/Business Name: HERBERT ROWLAND

Address: 369 EAST PARK DRIVE	
City, State, Zip: HARRIS BURG, PA 1711	
Phone: (717) 564-1131 Fax: (717) 564	-1158
Email: JHARMAND HRE-INC.COM	
8. CERTIFICATION	
I certify that ALL of the project information contained in this receipt size/configuration, project type, answers to questions) is true, acculocation, size or configuration changes, or if the answers to any que	rate and complete. In addition, if the project type,
change, I agree to re-do the online environmental review.	•
Thus Howner Co	9/25/2018
applicant project proponent signature	date

RIGHT LINE ©	7357	7357	U.S. Postal Service™ CERTIFIED MAIL® RECEIPT Domestic Mail Only For delivery information, visit our website at www.usps.com®.
CKER AT TOP OF ENVELOPE TO THE RETURN ADDRESS, FOLD AT DOTTER	70 0000 5211	70 0000 5211	Cartified Mail Fee \$ Extra Services & Fess (check box, add fee as eponopriete) Return Receipt (electronic)
PLACE ST OF THE P	7016 19	16 19	O02838.0426 Pennsylvania Game Commission Sent 7: Street 2 Division of Environmental Planning 2001 Elmerton Avenue Harrisburg, PA 17110-9797 PS Form 3800, April 2015 PSN 7530-02-000-9047 See Reverse for Instructions

Print your name and address on the reverse so that we can return the card to you. Attach this card to the back of the mailpiece, or on the front if space permits. Actives Addressed to: 002838.0426 Pennsylvania Game Commission Bureau of Wildlife Habitat Mgmt. Division of Environmental Planning 2001 Elmerton Avenue Harrisburg, PA 17110-9797 3. Service Type Adult Signature Certified Mail® Certified Mail® Certified Mail Restricted Delivery Certified Mail Rest	SENDER: COMPLETE THIS SECTION	COMPLETE THIS SECTION ON DELIVERY
Adult Signature Adult Signature Registered Mail™	Attach this card to the back of the mailpiece, or on the front if space permits.	X ☐ Agent ☐ Addressee B. Received by (Printed Name) ☐ C. Date of Delivery D. Is delivery address different from item 1? ☐ Yes
「山上 上 1 7 1 1 1 1 1 1 1 1 1 1 1 1 1 1 1 1	9590 9402 2117 6132 1117 83 Article Number (Transfer from service label) 7016 1970 0000 5211 7357	□ Adult Signature □ Adult Signature Restricted Delivery □ Certified Mail Restricted Delivery □ Collect on Delivery □ Collect on Delivery Restricted Delivery □ Insured Mail □ Insured Mail Restricted Delivery □ Registered Mail Restricted Delivery □ Signature Confirmation □ Restricted Delivery □ Registered Mail □





ZOMMONWEALTH OF PENNSYLVANIA ZAPENNSYLVANIA GAME COMMISSION

2001 Elmerton Avenue Harrisburg, PA 17110-9797 Wildlife Habitat Management (717) 787-6818

November 6, 2018

Mr. Jeff Harman Herbert, Rowland & Grubic, Inc. 369 East Park Drive Harrisburg, Pennsylvania 17111 jharman@hrg-inc.com

PNDI Receipt File: project_receipt_halifax_township_act_537__667792_FINAL_1.pdf

Re: Halifax Township Act 537 Plan

Halifax Township, Dauphin County, Pennsylvania

Dear Mr. Harman,

Thank you for submitting Pennsylvania Natural Diversity Inventory (PNDI) Environmental Review Receipt *project_receipt_halifax_township_act_537__667792_FINAL_1.pdf* for review. The Pennsylvania Game Commission (PGC) screened this project for potential impacts to species and resources of concern under PGC responsibility, which includes birds and mammals only.

No Impact Anticipated

PNDI records indicate species or resources of concern are located within the vicinity of the project. However, based on the information you submitted concerning the nature of the project, the immediate location, and our detailed resource information, the PGC has determined that no impact is likely. Therefore, no further coordination with the PGC will be necessary for this project at this time.

This response represents the most up-to-date summary of the PNDI data files and is <u>valid for two</u> (2) years from the date of this letter. An absence of recorded information does not necessarily imply actual conditions on site. Should project plans change or additional information on listed or proposed species become available, this determination may be reconsidered.

Should the proposed work continue beyond the period covered by this letter, please resubmit the project to this agency as an "Update" (including an updated PNDI receipt, project narrative and accurate map). If the proposed work has not changed and no additional information concerning listed species is found, the project will be cleared for PNDI requirements under this agency for two additional years.

This finding applies to impacts to birds and mammals only. To complete your review of state and federally-listed threatened and endangered species and species of special concern, please be sure that the U.S. Fish and Wildlife Service, the PA Department of Conservation and Natural

Mr. Jeff Harman November 6, 2018

Resources, and/or the PA Fish and Boat Commission have been contacted regarding this project as directed by the online PNDI ER Tool found at www.naturalheritage.state.pa.us.

Sincerely,

Olivia A. Braun

Environmental Planner

Division of Environmental Planning & Habitat Protection

Bureau of Wildlife Habitat Management Phone: 717-787-4250, Extension 3128

livial Blaun

Fax: 717-787-6957

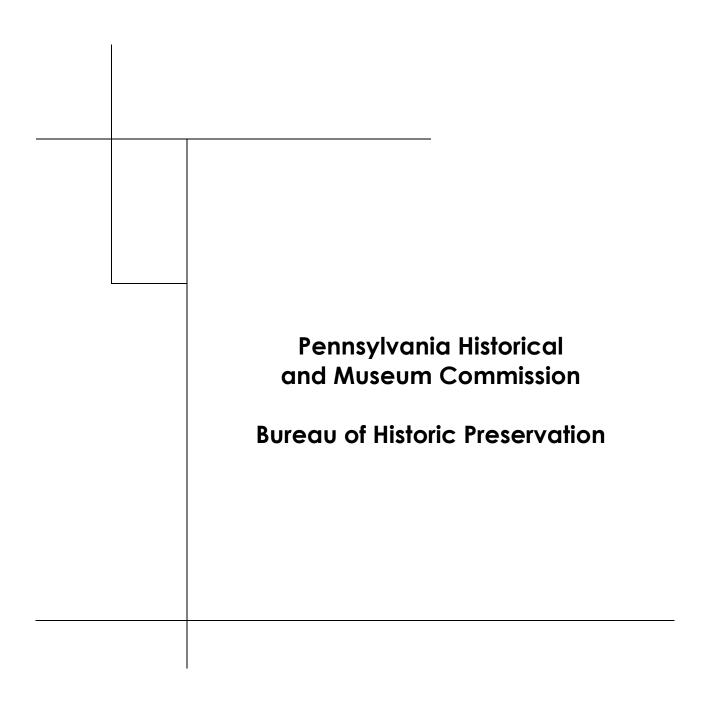
E-mail: Olbraun@pa.gov

A PNHP Partner



OAB/oab

cc: File







AN EMPLOYEE-OWNED COMPANY

CERTIFIED MAIL RETURN RECEIPT REQUESTED

September 26, 2018

Pennsylvania Historical and Museum Commission Bureau of Historic Preservation 400 North Street, Second Floor Harrisburg, Pennsylvania 17120-0093

Re:

Halifax Township Act 537 Plan

Halifax Township, Dauphin County, Pennsylvania

Dear Sir or Madam:

Attached is a Cultural Resource Notice and supplemental material relative to the above referenced project. Please review and comment at your earliest convenience.

Please contact me if you have any questions or need further information. I look forward to hearing from you.

Very Truly Yours,

Herbert, Rowland & Grubic, Inc.

Cory J. Salmon, E.I.T., PMP

Project Manager

CJS/JH 002838.0426

P:\0028\002838_0426\Admin\ACT 537 Plan\Draft Report\Appendices\Appendix J - Correspondence\PHMC\01 PHMC Letter.doc

Enclosures

c:

File

COMMONWEALTH OF PENNSYLVANIA DEPARTMENT OF ENVIRONMENTAL PROTECTION

CULTURAL RESOURCE NOTICE

APPLICANT'S ✓ CHECKLIST

Please check the following list to make sure that you have included all the required information. Place a checkmark in the column provided for all items completed and/or provided.

Failure to provide all of the requested information will delay the processing of the application and may result in the application being placed on hold with no action, or will be considered withdrawn and the application file closed.

	Requirement	Check ✓ If Included
1.	Attachments, where appropriate	
	a) Section B - Additional municipality information.	
	b) Section B - Additional county information.	
	c) Section H - 7.5' USGS Map (with defined boundaries of proposed activity).	✓
	d) Section H - Narrative description of proposed activity.	1
	e) Section H - Photographs of any buildings over 50 years old. Indicate what is to be done to all buildings in the project area.	
	f) Section H - Total acres in property under review. Of this acreage, total acres of earth disturbance for the proposed activity.	1
	g) Return receipt of delivery of Cultural Resource Notice to the Pennsylvania Historical and Museum Commission.	✓
2.	Mailings	
	a) Notice mailed to PHMC on <u>9/26/2018</u> .	
	b) Received return receipt from PHMC on	
	c) Submitted application to DEP Regional, Central, District Mining or Oil and Gas Mgmt. Office on with copy of return receipt from PHMC as proof of submittal. or	
	d) Submitted application to County Conservation District Office on with copy of Return Receipt from PHMC as proof of submittal.	
	Requests	Check ✓ If Included
3.	Attachments requested, where appropriate	
	a) Section H - Photographs of any buildings over 40 years old.	N/A
	b) Section H - Site maps of the proposed activity, if available.	1



PROJECT REVIEW FORM

Request to Initiate SHPO Consultation on State and Federal Undertakings

SHPO USE ONLY	Reviewers:/
DATE RECEIVED:	DATE DUE:
ER NUMBER:	HRSF:

REV: 06/2018 SECTION A: PROJECT NAME & LOCATION Is this a new submittal? YES NO O This is additional information for ER Number: County Dauphin Project Name Halifax Township Act 537 Plan Municipality Halifax Township Project Address Matamoras & Surrounding Areas City/State/Zip Halifax PA 17032 SECTION B: CONTACT INFORMATION & MAILING ADDRESS Cory J. Salmon, E.I.T. Name Phone (717) 564-1121 Company Herbert, Rowland & Grubic, Inc. (717) 564-1158 369 East Park Drive Street/PO Box Email csalmon@hrg-inc.com Harrisburg PA 17111 City/State/Zip SECTION C: PROJECT DESCRIPTION This project is located on: Federal property ✓ State property ✓ Municipal property Private property (check all that apply) List all federal and **Agency Type** Project/Permit/Tracking Number (if applicable) Agency/Program/Permit Name state agencies and State **PENNVEST** programs providing funds, Federal **USDA Rural Development** permits, licenses. Proposed Work - Attach project description, scope of work, site plans, and/or drawings Project includes (check all that apply): ✓ Construction Demolition Rehabilitation Disposition Total acres of project area: 20,339 Total acres of earth disturbance: 5 Yes O No Are there any buildings or structures within the project area? Approximate age of buildings: None Disturbed Name of historic Does this project involve properties listed in or Unsure Yes No property or historic eligible for the National Register of Historic Places, or O 0 O districts designated as historic by a local government? Attachments - Please include the following information with this form Please print and mail completed form and Map - 7.5' USGS quad showing project boundary and Area of Potential Effect all attachments to: Description/Scope - Describe the project, including any ground disturbance PHMC and previous land use **State Historic Preservation Office** Site Plans/Drawings – Indicate past and present land use, location and dates 400 North St. of buildings, and proposed improvements Commonwealth Keystone Building, 2nd Floor Photographs – Attach prints or digital photographs showing the project site, Harrisburg, PA 17120-0093 including images of all buildings and structures keyed to a site plan SHPO DETERMINATION (SHPO USE ONLY) The project will have **NO ADVERSE EFFECTS WITH CONDITIONS** (see There are NO HISTORIC PROPERTIES in the Area of Potential Effect attached) $\ \square$ The project will have **NO EFFECT** on historic properties ☐ SHPO REQUESTS ADDITIONAL INFORMATION (see attached) $\ \square$ The project will have **NO ADVERSE EFFECTS** on historic properties: SHPO REVIEWER: DATE:

Halifax Township Act 537 Plan PHMC Request

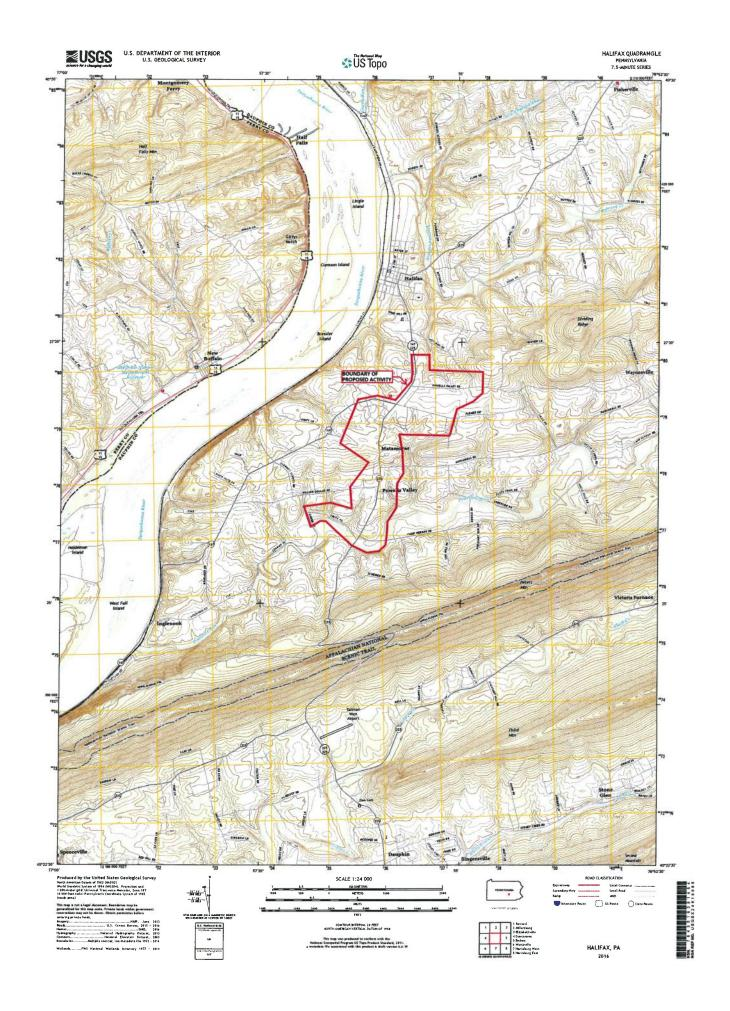
Project Narrative

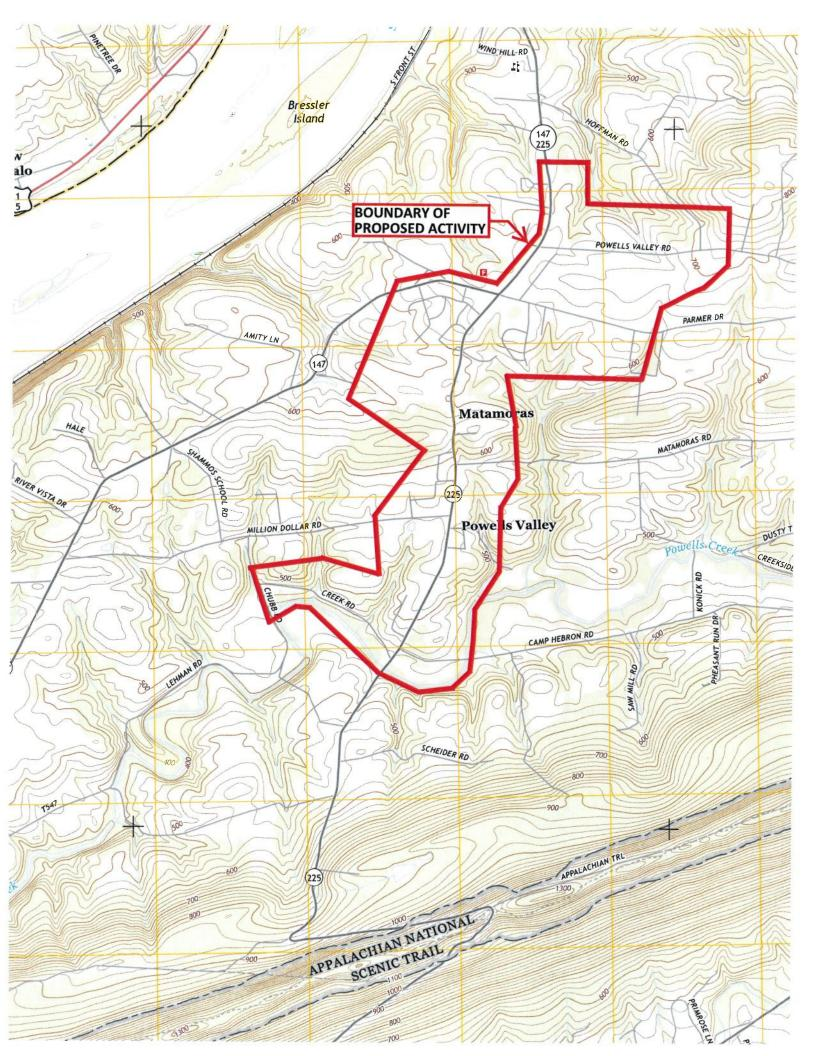
Halifax Township is currently preparing an Act 537 Plan for the entire Township. There are three focus areas in the Township. The first focus area generally consists of the Matamoras, Route 147 & 225, and Triangle & Lenker Estates areas located within the Township. The second and third focus areas are the areas surrounding the community of Tourist Park and surrounding the Fetterhoff Church, both located within the Township.

At this time, the only sewer extension proposed to be included in the 0-5 year planning period for the Township will serve the Matamoras, Route 147 & 225, and Triangle & Lenker Estates areas. The proposed sewer extension is indicated on the attached map. Sewer like construction work in this area will likely involve the installation of a combination of gravity sewer main, low-pressure sewer main, pumping station and individual grinder pump units at select residences. The sewer installation will connect to the existing Halifax Area Water and Sewer Authority's collection system near the intersection of Routes 147 and 225 in Halifax Township.

Some of the structures in this area may be over 50 years old. However, none of the structures within the area will be impacted by this project, as all new facilities – with the exception of proposed pump stations – will be constructed below grade, mostly within Township and PennDOT rights-of-way.

The total area studied is the entire Halifax Township which comprises approximately 20,339 acres. The disturbance from the potential Matamoras sewer extension would be approximately five (5) acres.





T		40	40	U.S. Postal Service™ CERTIFIED MAIL® RECEIPT Domestic Mail Only
L. Iu	RIGHT	L-	L-	For delivery information, visit our website at www.usps.com®.
5211	ELOPE TO THE	5211	5211	Cartified Mail Fee \$ Extra Services & Fees (check box, add fee as appropriete) ☐ Return Receipt (hardcopy) \$
0000	AT TOP OF ENV N ADDRESS, FC	0000	0000	Return Receipt (electronic) \$ Postmark Certified Mail Restricted Delivery \$ Here Adult Signature Required \$ Adult Signature Restricted Delivery \$
1970	AGE STROKER OF THE RETURN OF FR	1970	1970	Postage STOTATE 002838.0426 Sept. 70 PA Historical and Museum Commission
7016	a i	7076	7076	Sont To Bureau of Historic Preservation Street 400 North Street, Second Floor City, St. Harrisburg, PA 17110-0093 PS Form 3800, April 2015 FGN 7530-02-000-9047 See Reverse for Instructions

SENDER: COMPLETE THIS SECTION	COMPLETE THIS SECTION ON DELIVERY
Complete items 1, 2, and 3.	A. Signature
Print your name and address on the reverse so that we can return the card to you.	X Agent
Attach this card to the back of the mailpiece, or on the front if space permits.	B. Received by (Printed Name) C. Date of Delivery
002838.0426 PA Historical and Museum Commission Bureau of Historic Preservation 400 North Street, Second Floor Harrisburg, PA 17110-0093	D. Is delivery address different from item 1? ☐ Yes If YES, enter delivery address below: ☐ No
9590 9402 2117 6132 1115 54	3. Service Type ☐ Adult Signature ☐ Adult Signature Restricted Delivery ☐ Certified Mail® ☐ Certified Mail® ☐ Certified Meil Restricted Delivery ☐ Certified Meil® ☐ Restricted Delivery ☐ Registered Meil Restricted Delivery
Article Number (Transfer from service label) Form 3811, July 2015 PSN 7530-02-000-9053	□ Collect on Delivery □ Collect on Delivery Restricted Delivery □ Insured Mail □ Insured Mail Restricted Delivery (over \$500) □ Collect on Delivery Merchandise □ Signature Confirmation Restricted Delivery





November 2, 2018

Cory J. Salmon, EIT, PMP HRG 369 East Park Drive Harrisburg, PA 17111

RE: ER 2019-0011-043-B, Act 537 Plan, Matamoras Extension, proposed recommended alternative, Halifax Township, Dauphin County, PA

Dear Mr. Salmon:

Thank you for submitting information concerning the above referenced project. The Pennsylvania State Historic Preservation Office (PA SHPO) reviews projects in accordance with state and federal laws. Section 106 of the National Historic Preservation Act of 1966, and the implementing regulations (36 CFR Part 800) of the Advisory Council on Historic Preservation, is the primary federal legislation. The Environmental Rights amendment, Article 1, Section 27 of the Pennsylvania Constitution and the Pennsylvania History Code, 37 Pa. Cons. Stat. Section 500 et seq. (1988) is the primary state legislation. These laws include consideration of the project's potential effects on both historic and archaeological resources.

Thank you for the plan of the preferred alternative and for providing additional information during our telephone conversation this afternoon. Our remarks are as follows:

Archaeological Resources

As the vast majority of the infrastructure locations will involve existing roads and streets or other previously developed locations, the only section that may be archaeologically sensitive is the vicinity of the proposed location of Pump Station 1, at the southern end of the project area. Based on an evaluation by our staff, including a review of the Statewide Pre-Contact Predictive Model, there is a high probability that National Register significant archaeological sites are present within this part of the project area. These resources could be adversely affected by project activities. Our review considers the locations of known archaeological resources, soil type, topographic setting, slope direction and distance to water, among other regionally specific predictive factors for archaeological site locations. It is our opinion that a Phase I archaeological survey should be conducted to locate potentially significant resources. Guidelines and instructions for conducting all phases of archaeological survey in Pennsylvania are available on our website http://www.phmc.pa.gov/Preservation/About/Forms and Guidance/SHPO-Guidelines-Archaeological-Investigation.pdf.

Above Ground Resources

Based on our files and the information provided, it is our opinion that there are no above ground historic properties present. Should new information be brought to your attention regarding historic properties located within the project area of potential effect, please notify the PA SHPO at (717) 783-8947 for reconsideration of the project.

Cory Salmon 2019-0011-043-B November 2, 2018 Page 2

Please contact me at (717) 772-0925 or dmclearen@pa.gov if you have any questions.

Sincerely,

Dylone.

Douglas C. McLearen, Chief Division of Environmental Review

	Pennsylvania Department of Environmental Protection

Salmon, Cory

From: Sweger, Bethany <bsweger@pa.gov>
Sent: Tuesday, November 06, 2018 3:46 PM

To: Salmon, Cory; Ellinger, Ed

Cc: Wagner, Timothy

Subject: RE: Halifax Twp. - Dauphin Co. Draft Act 537 Plan

Good afternoon Gentlemen -

To follow up our telephone conversation regarding this plan, I talked to Tim about the funding issue (comment #5). The funding contingency cannot be linked to a specific dollar amount user rate or % grant. The general statement as written in the draft plan is acceptable to DEP. I apologize for the misunderstanding. Let me know if you have any questions.

Thanks, Bethany

Bethany L. Sweger | Sewage Planning Specialist

Department of Environmental Protection SouthCentral Regional Office

909 Elmerton Avenue | Harrisburg, PA 17110 Phone: 717.705.4761 | Fax: 717.705.4760

www.dep.pa.gov

From: Sweger, Bethany

Sent: Tuesday, October 30, 2018 12:04 PM

To: 'csalmon@hrg-inc.com' <csalmon@hrg-inc.com>

Cc: Wagner, Timothy <tiwagner@pa.gov>; Sigouin, Mark <msigouin@pa.gov>

Subject: Halifax Twp. - Dauphin Co. Draft Act 537 Plan

Good afternoon Cory -

Mike Morris is no longer working for the planning section, so I wanted to get back to you with comments regarding the Halifax Township draft plan. I reviewed the plan along with Mark Sigouin, our hydrogeologist. We offer the following comments:

- 1. The maps submitted with the final adopted plan should be of large enough scale to be useful to the Department. All sample locations should be plotted and the map keyed to a table containing the results.
- 2. The nitrate map needs to show ¼ mile radii around all samples that exceed 5 mg/l nitrate-nitrogen. Areas with clusters of high nitrate wells should be noted. Preliminary hydrogeologic studies will be required in these areas.
- 3. The draft on-lot sewage management ordinance contains a five-year septic tank pumping schedule. DEP regulations (Chap. 71, Sec. 71.73) require on-lot systems be pumped every three years. The ordinance should reflect DEP regulations.
- 4. Four years to implement the sewage management ordinance appears a little excessive. The Department recommends the Township consider adopting the ordinance in 2019, and begin implementation by 2020.
- 5. The public sewer extension implementation schedule cannot be contingent on funding.

Please let me know if you have any questions regarding the comments.

Thanks,

Bethany

Bethany L. Sweger | Sewage Planning Specialist Department of Environmental Protection SouthCentral Regional Office 909 Elmerton Avenue | Harrisburg, PA 17110 Phone: 717.705.4761 | Fax: 717.705.4760

www.dep.pa.gov

Responses to PA Department of Environmental Protection Comments Dated October 30, 2018

General Comments:

- 1. Acknowledged and corrected. The enlarged map has been provided with the Final Plan
- 2. Acknowledged and updated. The radii were already shown, clusters have been noted and notation has been added to the Final Plan stating any proposed future development in these areas will require preliminary hydrogeologic studies (Page 3-16).
- 3. Acknowledged and updated. The Ordinance template has been changed to show an initial 3 year cycle instead of 5. As noted in the Plan, this is a template and the Final Ordinance developed by the Township will likely vary from the exact template provided.
- 4. Acknowledged and updated. In lieu of "years after the plan's implementation," hard deadlines have been set for the development and implementation of the ordinance. Finalization and adoption are proposed for years 2020-2021 and implementation is proposed for years 2021-2022. The Township is committed to meeting these deadlines. These changes are shown on implementation schedule located in the Executive Summary and Chapter 8.
- 5. No change in language required per follow-up email received from PA DEP on November 6, 2018.